PUBLIC NOTICE

PERMIT APPLICATION: NRS 06-258

APPLICANT: Earlene M. Teaster

City of Pigeon Forge P.O. Box 1350

Pigeon Forge, TN 37868-1350

(865) 429-7312

LOCATION: Located between Teaster Lane and the proposed extension of Jake Thomas Road in the vicinity of the former Jake Thomas Farm in Pigeon Forge. northeast of the intersection of Jake Thomas Road and Teaster Lane in Pigeon Forge; West Prong Little Pigeon River, Pigeon Forge, Sevier County. lat 35.8048N - long 83.5655W

WATERSHED DESCRIPTION: Lower French Broad Watershed (HUC 06010107). West Prong Little Pigeon River. Approximately 8.1 miles of the West Prong in Sevier County is on the 303 (d) list. Subject property is vacant land with open field and woodlots. Surrounding land use is open field and woodlots to the north and heavy commercial to the south and west. The affected watershed has been determined to be Tier 1.

PROJECT DESCRIPTION: The applicant proposes to construct 2800 linear feet of roadway called Pigeon Falls Lane to alleviate regional traffic problems. Under separate application and in this Public Notice is the expansion of the intersection of Jake Thomas Road and Teaster Lane (NRS No. 07-034) to accommodate nine lanes of traffic in each direction and an extension of Jake Thomas Road northeast to Middle Creek Road. Pigeon Falls Lane will serve the proposed Pigeon Falls Village (NRS Application NO. 06-250 in this Public Notice) and as access from Pigeon Forge to other venues such as the Dollywood Theme Park in Pigeon Forge.

Pigeon Falls Village is both the primary economic engine for, and the beneficiary of, the City of Pigeon Forges Tourism Development Zone (TDZ) sales tax increment bonding, as the project's projected \$40 million in total annual sales tax generation is the dominant funding source for the City of Pigeon Forge's \$182 million bonded infrastructure development program. In fact, \$120 million is budgeted for public improvements that directly benefit Pigeon Falls Village, including a 140,000 sq. ft. civic events center, 5,000 garage and surface parking spaces, four miles of four-and six-lane roads with seven new signalized intersections and a new Central Trolley Station.

All of the proposed roadway and developments are integrated and interdependent and the location is critical because of its central location in the City and its proximity to existing and proposed road infrastructure.

The applicant made efforts to avoid stream impacts but because of existing and proposed development the City's option for acquiring right-of-way is limited. Topography, regional traffic concerns and regional road improvements were related to the need to locate the road at its proposed location.

Approximately 1,102 linear feet (and 297 feet of ephemeral) will be filled to an unnamed tributary to the West Prong of the Little Pigeon River. The unnamed tributary is approximately 4-6 feet wide, average channel depths of 4-6 feet upstream and 3-4 feet downstream, a mud and silt

substrate and water depths of 2-4 inches. In-stream habitat is very limited; pools, riffles, pointbars, were not visible in most of the stream. Macroinvertebrates

PIGEON FALLS LANE NRS 06.258 PAGE 2.

observed include stonefly larvae, mayfly larvae, snails, riffle beetle and others. In areas where fill material is to be placed over the existing channel french drains and pipe will be used in the channel to collect the subsurface seeps and springs. An impermeable layer will be constructed over the french drain and pipe to separate the subsurface flow from the proposed development. In addition, a collection system is designed to collect stormwater runoff from the majority of the new proposed roadways (Pigeon Falls Lane and the Jake Thomas Road extension NRS #07-034 also in this Public Notice under separate application). A portion of the existing Teaster Lane will be retrofitted with the collection system during the proposed road improvements. The collection system will collect the runoff and transfer it to a subsurface treatment system to be located on the City's portion of the terrace area. In addition to the proposed stormwater management system the City is committed to using pervious pavement in their proposed parking areas. The parking area will be graded to drain towards eight foot pervious concrete strips underlain by a perforated pipe embedded in gravel. These pavement strips will collect stormwater runoff and facilitate infiltration for up to a 10-year storm.

Suitable mitigation sites in the area were not identified during a search by the applicant, and therefore compensatory stream mitigation for impacts to 1,102 linear feet of stream will consist of a payment of \$200/ linear foot to then Tennessee Stream Mitigation Program (TSMP).

The division will conduct a public Hearing on this and three other projects proposed in this general vicinity of Pigeon Forge. The Hearing will be held on Thursday, June 28, 2007 at 6:00 P.M. EDT in the Council Meeting Room of the City Complex of Pigeon Forge, 225 Pine Mountain Road, Pigeon Forge; (865) 429-7474. A separate notice for the Public Hearing is included in this Public Notice.

USGS TOPOGRAPHIC QUADRANGLE: Pigeon Forge 156 SE

PERMIT COORDINATOR: Mike Lee

No decision has been made whether to issue or deny this permit. The purpose of this notice is to inform interested parties of this permit application and to ask for comments and information necessary to determine possible impacts to water quality. Persons wishing to comment on the proposal are invited to submit written comments to the department. Written comments must be received within **thirty days of the date that this notice is posted**. Comments will become part of the record and will be considered in the final decision. The applicant's name and permit number should be referenced.

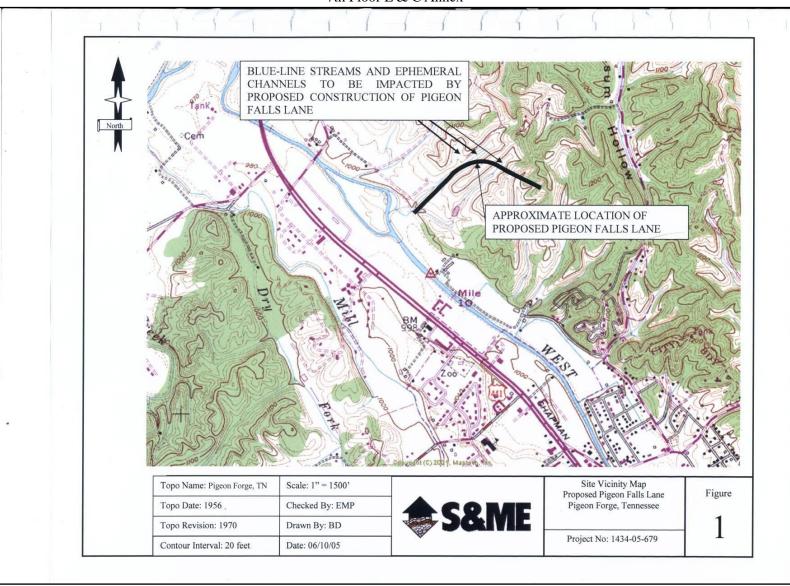
In anticipation of public interest for the proposed development the applicant has voluntarily elected to hold a public hearing, as referenced previously in this notice.

The permit application, supporting documentation including detailed plans and maps, and related comments are available at the department's address for review and/or copying. The department's address is:

Tennessee Department of Environment & Conservation Division of Water Pollution Control, Natural Resources Section

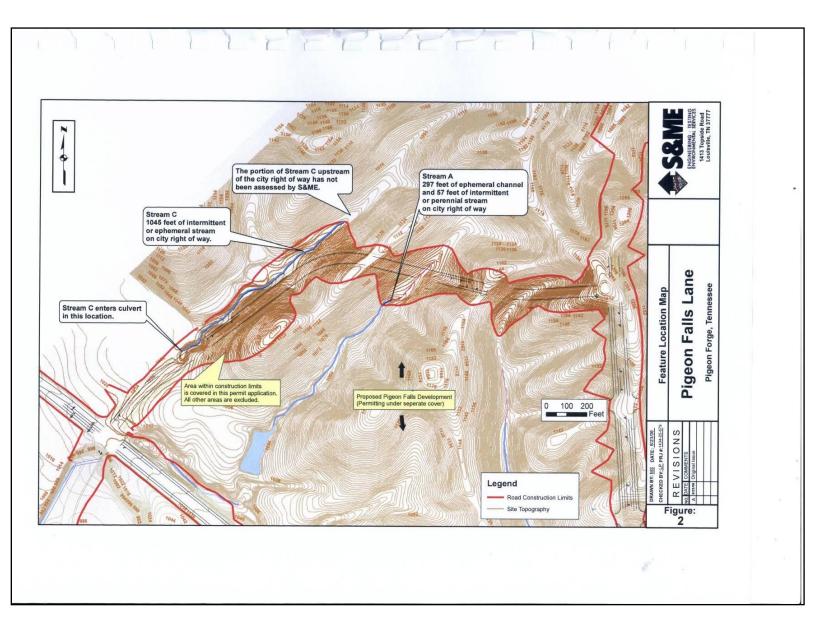
PIGEON FALLS LANE NRS 06.258 PAGE 3.

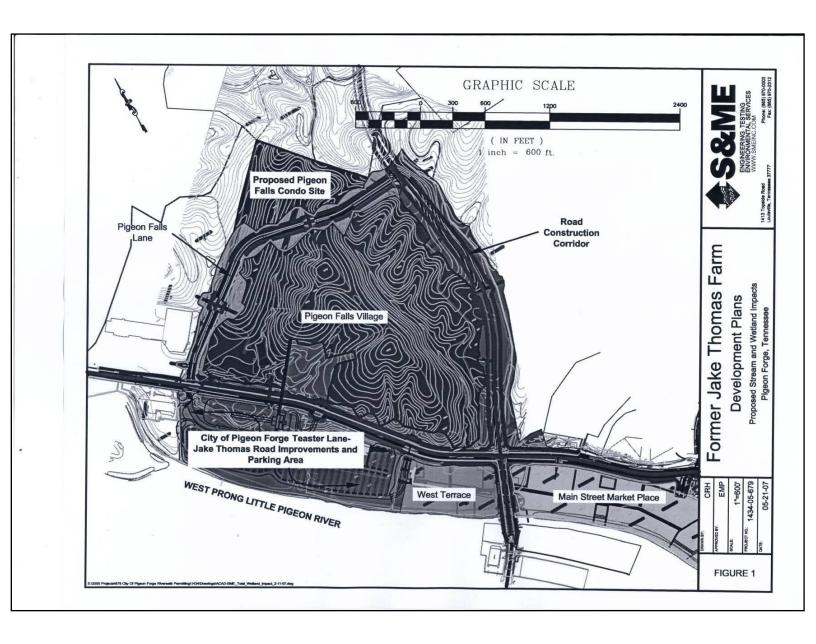
7th Floor L & C Annex



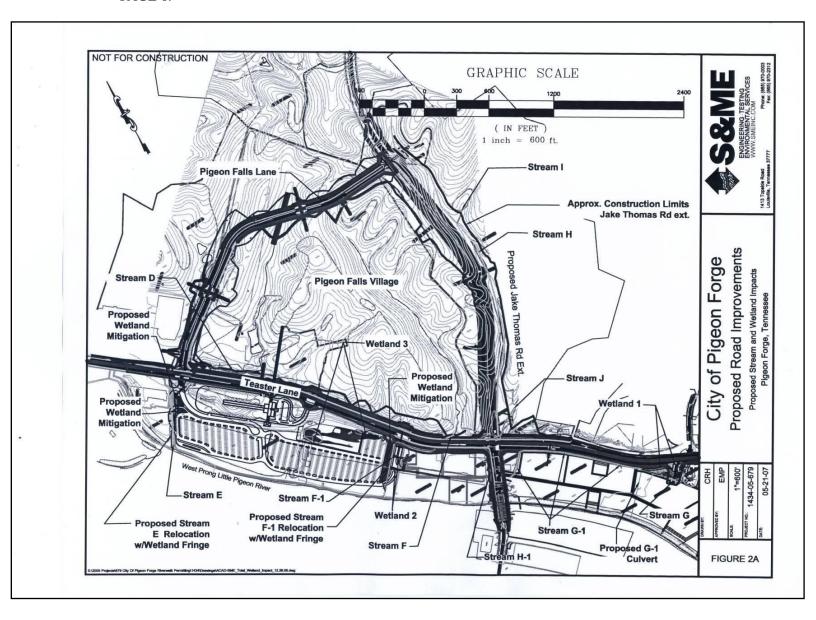
401 Church Street Nashville, TN 37243

In deciding whether to issue or deny a permit, the department will consider all comments on record and the requirements of applicable federal and state laws.





PIGEON FALLS LANE NRS 06.258 PAGE 6.



PIGEON FALLS LANE NRS 06.258 PAGE 7.

FIGURE 3 REPRESENTATIVE PHOTOGRAPHS

PROJECT NO.: 1434-05-679 CAMERA MAKE: Sony MVC-FD75 PROJECT NAME: Pigeon Falls Lane LOCATION: Pigeon Forge, Tennessee



PHOTOGRAPH NO.: 1 DATE: 6/28/06 PHOTOGRAPHER: S. Smith COMMENTS: Upper reach of stream.



PHOTOGRAPH NO.: 2 DATE: 6/28/06 PHOTOGRAPHER: S. Smith COMMENTS: Lower reach of stream, facing upstream.